Galveston and the Great Storm of 1900



0. Galveston and the Great Storm of 1900 - Story Preface

- 1. CAPE VERDE HURRICANES
- 2. WEATHER PREDICTIONS IN 1900
- 3. STORM WARNINGS
- 4. RISING WATER
- 5. SHOCK
- 6. WORST U.S. DISASTER
- 7. THE VICTIMS
- 8. THE SURVIVORS
- 9. THE HARBOR
- 10. DESTRUCTION EVERYWHERE
- 11. CLARA BARTON HELPS
- 12. A NEW SEA WALL
- 13. MEMORY OF THE DISASTER
- 14. A STORY OF TRAGEDY



Photograph depicting hurricane damage caused by the "Great Storm of 1900." Created by Keystone View Company, and maintained at the Library of Congress, the image has this title: "Seeking valuables in the wreckage, Galveston, Texas."

Sunday, September 9th, 1900, revealed one of the most horrible sights that ever a civilized people looked upon.

Isaac Cline September 23, 1900

It was the <u>peak of hurricane season</u> - September 8, 1900. The waters of the Gulf of Mexico were hot. <u>Very hot</u>. Just the kind of hot a tropical storm needs to grow into a hurricane.

A storm that began in late August <u>near</u> the <u>Cape Verde</u> Islands, off Africa's <u>west coast</u>, had reached Cuba by September 5th. In the days of primitive weather instruments, meteorologists on the island had developed an amazing ability to forecast major storms. They predicted *this* tropical storm would intensify when it left Cuba.

Those Cuban forecasters believed something else. They were sure the storm would continue on its westward path, toward Texas.

Those early forecasters were right. Due to the arrogance of <u>some folks</u> in the <u>U.S. Weather Bureau</u>, however, people in the direct path of the "Great Storm of 1900" didn't know their lives and property were in grave danger.

When the <u>storm reached Galveston</u>, an island off the Texas shore, it temporarily buried the town and its people with sea water. It is believed that <u>over 8,000 people died</u> within a few hours.

It remains the worst natural disaster in U.S. history.

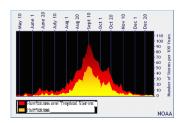
See Alignments to State and Common Core standards for this story online at:

http://www.awesomestories.com/asset/AcademicAlignment/Galveston-and-the-Great-Storm-of-1900

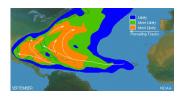
See Learning Tasks for this story online at:

http://www.awesomestories.com/asset/AcademicActivities/Galveston-and-the-Great-Storm-of-1900


Media Stream



Reary-com., see a see a









Hurricanes and Tropical Storms - Peak of Season

Image from NOAA; online, courtesy NOAA.

View this asset at:

http://www.awesomestories.com/asset/view/Hurricanes-and-Tropical-Storms-Peak-of-Season

Sea Surface Temperature Graph - Hurricane Formation

Image online, courtesy NOAA.

View this asset at:

http://www.awesomestories.com/asset/view/Sea-Surface-Temperature-Graph-Hurricane-Formation

NOAA - Hurricane Prevailing Tracks for Month of September

Image online, courtesy NOAA. For a more detailed explanation of this graphic - and a comparison to other months during hurricane season - see NOAA's "Hurricane Climatology."

View this asset at:

 $\underline{\text{http://www.awesomestories.com/asset/view/NOAA-Hurricane-Prevailing-Tracks-for-Month-of-September}$

Map Depicting Location of Cape Verde Islands

Map depicting location of the Cape Verde Islands by Waldir, online courtesy Wikimedia Commons.

License: This photo is licensed under the <u>Creative Commons Attribution ShareAlike 3.0 License</u>. In short: You are free to share and make derivative works of it under the conditions that you appropriately attribute it, and that you distribute it only under a license identical to this one. View this asset at:

http://www.awesomestories.com/asset/view/Map-Depicting-Location-of-Cape-Verde-Islands

Isaac's Storm - by Erik Larson

Image of book cover online, courtesy Amazon.

View this asset at: http://www.awesomestories.com/asset/view/Isaac-s-Storm-by-Erik-Larson

Galveston and the Great Storm of 1900

View this asset at:

http://www.awesomestories.com/asset/view/Galveston-and-the-Great-Storm-of-1900-Illustration-