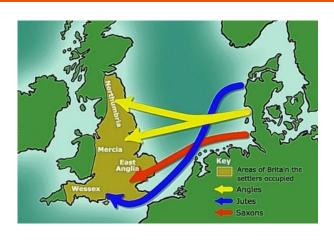
INVADING ANGLO-SAXONS



- 0. INVADING ANGLO-SAXONS Story Preface
- 1. ROME LEAVES A POWER VACUUM
- 2. WOLVES ENTER THE FOLD

3. INVADING ANGLO-SAXONS

- 4. DEFENDERS BECOME INVADERS
- 5. A CHANGING CULTURE
- 6. WHO WERE THE GEATS?
- 7. SOURCE of the STORY
- 8. THE STORY SETTING
- 9. HEOROT: THE MEAD-HALL
- 10. TROLLS
- 11. GRENDEL
- 12. BEOWULF
- 13. GRENDEL'S MOTHER
- 14. BATTLES and RUNE STONES



This map helps us to understand where Briton's defenders, then invaders, originated after Rome's legions left Britannia undefended. Map online via Wikimedia Commons.

According to <u>Venerable Bede</u>, the Angles came <u>from</u> "Angulus," near today's Danish-German border. In fact, <u>Schleswig-Holstein</u> (the northern area of modern Germany), still has a district called <u>Angeln</u>.

The Saxons came from the coast <u>between</u> the <u>Elbe</u> and <u>Weser</u> River valleys. A <u>third group</u> of foreigners who would soon populate Rome's former province - <u>the Jutes</u> - resided north of the Angles in Jutland (<u>modern</u> Denmark).

At first, the Britons were able to pay their foreign defenders. But as more and more Anglo-Saxons descended on Britain, compensating them became increasingly difficult. Soon the immigrants "took" what was not theirs.

As word about good-land-for-the-taking reached tribesmen still living in their own lands, hoards of uninvited "barbarians" reached Britain's shores. <u>Their intent</u> was not to help the Britons resist the Picts and Scots. Their intent was to settle the land themselves. Some of their early <u>settlements</u>, based on archeological evidence, incorporate towns which are still important today.

Largely undefended, remaining Romans and native Britons fled to modern <u>Wales</u> and <u>Cornwall</u>. It wasn't the first time Saxons had invaded their land. That had happened as early as 409 A.D. But this time, with no legions to protect them, resistance proved extremely difficult.

Saxons attacked the southern part of Britannia from northern Germany, as did Angles and Jutes. When so much of the south was occupied by Angles, the area was called <u>Angle-land</u> (scroll down 20%) from which the country - England - later took its name.

<u>Celtic tribes</u>, who had caused Britons to seek help in the first place, continued to inhabit the <u>northern part</u> of the territory. Fierce as they were, they remained independent during this time frame.

The Picts (Rome's old nemesis) and the Scots (originally from Ireland) were the two main <u>northern tribes</u>. They ultimately <u>united</u> under one king (Kenneth MacAlpin) to form Scotland (<u>Kingdom of Alba</u>) in 843, although the islands and highlands were not part of that early country. (William Shakespeare, parenthetically, later wrote about a <u>real king of Scotland</u> at the end of those Dark Ages. He called him Macbeth.)

Invited "Anglo-Saxon" defenders had become unwelcome invaders who were in the country to stay. As Britons resisted, the land descended into chaos.

See Alignments to State and Common Core standards for this story online at:

http://www.awesomestories.com/asset/AcademicAlignment/INVADING-ANGLO-SAXONS-Beowulf

See Learning Tasks for this story online at:

http://www.awesomestories.com/asset/AcademicActivities/INVADING-ANGLO-SAXONS-Beowulf

Media Stream



Migrations of Saxons, Angles and Jutes - Map

Image online, courtesy the <u>University of Florida</u> website.

View this asset at:


http://www.awesomestories.com/asset/view/Migrations-of-Saxons-Angles-and-Jutes-Map



Angeln - Map

Image online, courtesy the <u>dolleruper-schaufenster</u> website.

View this asset at: http://www.awesomestories.com/asset/view/Angeln-Map



The Anglo-Saxons - Edited by James Campbell

Image online, courtesy amazon.com website.

View this asset at:

http://www.awesomestories.com/asset/view/The-Anglo-Saxons-Edited-by-James-Campbell



Saxons - General Location before Migration

Image online, courtesy the wkarte website.

PD

View this asset at:

http://www.awesomestories.com/asset/view/Saxons-General-Location-before-Migration



Elbe River

Image online, courtesy the wehlen website.

View this asset at: http://www.awesomestories.com/asset/view/Elbe-River



Weser River

Image online, courtesy the <u>pamir.chez-alice</u> website.

View this asset at: http://www.awesomestories.com/asset/view/Weser-River

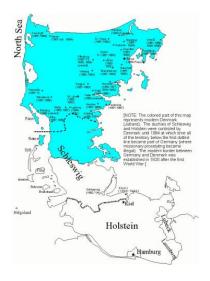


Group Migrations to Britain - Map

Image online, courtesy the <u>Lowlands-L</u> website.

View this asset at:

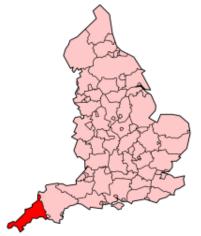
http://www.awesomestories.com/asset/view/Group-Migrations-to-Britain-Map



<u>Jutland - Denmark</u>

Image online, courtesy the Drive Alive! website.

View this asset at: http://www.awesomestories.com/asset/view/Jutland-Denmark



Cornwall - Map Locator

Image online, courtesy Wikimedia Commons.

PD

View this asset at: http://www.awesomestories.com/asset/view/Cornwall-Map-Locator



Early Settlements - English Cities - Map

Image online, courtesy Minnesota State University website.

View this asset at:

http://www.awesomestories.com/asset/view/Early-Settlements-English-Cities-Map



<u>Pictland - Scotland's Predecessor</u>

Image online, courtesy the Mystical Scotland website.

View this asset at:

http://www.awesomestories.com/asset/view/Pictland-Scotland-s-Predecessor



INVADING ANGLO-SAXONS

View this asset at:

http://www.awesomestories.com/asset/view/INVADING-ANGLO-SAXONS-Illustration-